

ORDINANCE 22-XX

AN ORDINANCE OF THE CITY OF ALACHUA, FLORIDA, RELATING TO THE AMENDMENT OF THE OFFICIAL ZONING ATLAS; AMENDING THE OFFICIAL ZONING ATLAS FROM CORPORATE PARK (CP) TO RESIDENTIAL MULTIPLE FAMILY – 15 (RMF-15) ON A ±27.88 ACRE PROPERTY; GENERALLY LOCATED NORTH OF THE US 441/INTERSTATE 75 INTERCHANGE, NORTH OF NW 161ST TERRACE, AND WEST OF INTERSTATE 75; A PORTION OF TAX PARCEL NUMBER 03049-000-000; REPEALING ALL ORDINANCES IN CONFLICT; PROVIDING SEVERABILITY; AND PROVIDING AN EFFECTIVE DATE.

RECITALS

WHEREAS, an application for a Site-Specific Amendment to the Official Zoning Atlas ("Amendment"), as described below, has been filed with the City; and

WHEREAS, on June 2, 2022 the City advertised a public hearing to be held before the Planning and Zoning Board, sitting as the Local Planning Agency ("LPA"); and

WHEREAS, on June 14, 2022 the LPA conducted a quasi-judicial public hearing on the proposed Amendment and the LPA reviewed and considered all comments received during the public hearing concerning the proposed Amendment and made its recommendation to the City Commission; and


WHEREAS, on _____, 2022, and on _____, 2022, the City advertised public hearings to be held before the City Commission; and

WHEREAS, on _____, 2022, and on ______, 2022, the City Commission conducted quasi-judicial public hearings on the proposed Amendment and provided for and received public participation at both public hearings; and

WHEREAS, the City Commission has determined and found the proposed Amendment to be consistent with the City's Comprehensive Plan and the City's Land Development Regulations ("LDRs"); and

WHEREAS, for reasons set forth in this ordinance that is hereby adopted and incorporated as findings of fact, the Alachua City Commission finds and declares that the enactment of this Amendment is in the furtherance of the public health, safety, morals, order, comfort, convenience, appearance, prosperity, or general welfare.





NOW THEREFORE BE IT ORDAINED BY THE CITY COMMISSION OF THE CITY OF ALACHUA, FLORIDA:

Section 1. Findings of Fact and Conclusions of Law

- 1. The above recitals are true and correct and are incorporated herein by reference.
- 2. The proposed Amendment is in compliance with the City's LDRs
- 3. The proposed Amendment will not cause a reduction in the adopted level of service standards for transportation, water, sewer, waste, stormwater, recreation, and public schools.

Section 2. Official Zoning Atlas Amended

The Official Zoning Atlas is hereby amended from Corporate Park (CP) to Residential Multiple Family – 15 (RMF-15) on a portion of Tax Parcel Number 03049-000-000, in accordance with the legal description found in Exhibit "A" and map found in Exhibit "B" attached hereto and incorporated herein.

Section 3. Ordinance to be Construed Liberally

This ordinance shall be liberally construed in order to effectively carry out the purposes hereof which are deemed to be in the best interest of the public health, safety, and welfare of the citizens and residents of Alachua, Florida.

Section 4. Repealing Clause

All ordinances or parts of ordinances in conflict herewith are, to the extent of the conflict, hereby repealed.

Section 5. Severability

It is the declared intent of the City Commission of the City of Alachua that, if any section, sentence, clause, phrase, or provision of this ordinance is for any reason held or declared to be unconstitutional, void, or inoperative by any court or agency of competent jurisdiction, such holding of invalidity or unconstitutionality shall not affect the remaining provisions of this ordinance, and the remainder of the ordinance after the exclusions of such part or parts shall be deemed to be valid.

Section 6. Effective Date

This ordinance shall take effect immediately upon its adoption by the City Commission and the signature of the Mayor.

City of City of THE GOOD LIFE COMMUNITY

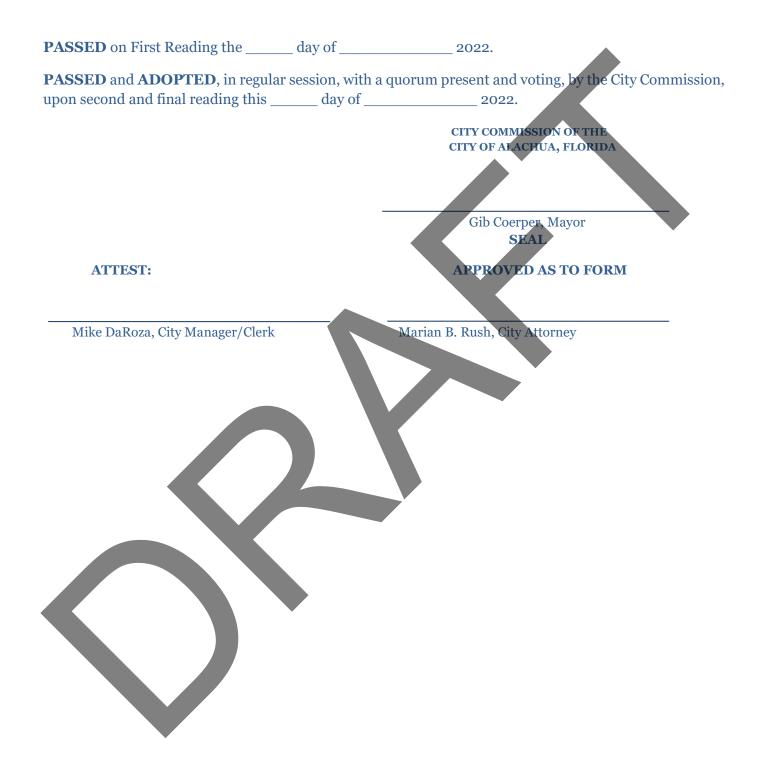




EXHIBIT "A"

LEGAL DESCRIPTION:

A PARCEL OF LAND SITUATED IN A PORTION OF SECTION 9, TOWNSHIP 8 SOUTH, RANGE 18 EAST, ALACHUA COUNTY, FLORIDA, AND BEING MORE PARTICULARLY DESCRIBED AS FOLLOWS:

FOR POINT OF REFERENCE, COMMENCE AT THE NORTHEAST CORNER OF SECTION 9, TOWNSHIP 8 SOUTH, RANGE 18 EAST, ALACHUA COUNTY, FLORIDA; THENCE SOUTH 89°42'41" WEST, ALONG THE NORTH LINE OF SAID SECTION 9, A DISTANCE OF 1166.41 FEET TO A POINT LOCATED AT THE WESTERLY RIGHT OF WAY LINE OF INTERSTATE NO. 75 (300' WIDE RIGHT OF WAY), SAID POINT BEING THE POINT OF BEGINNING AND LYING ON A CURVE CONCAVE WESTERLY, HAVING A RADIUS OF 5579.58 FEET, AND BEING SUBTENDED BY A CHORD HAVING A BEARING AND DISTANCE OF SOUTH 13°04'09" EAST, 1852.93 FEET; THENCE SOUTHERLY ALONG THE ARC OF SAID CURVE AND SAID WESTERLY RIGHT OF WAY LINE, THROUGH A CENTRAL ANGLE OF 19°06'58", AN ARC DISTANCE OF 1861.56 FEET; THENCE DEPARTING SAID WESTERLY RIGHT OF WAY LINE, NORTH 90°00'00" WEST, A DISTANCE OF 969.51 FEET; THENCE NORTH 0° 00' 00" EAST, A DISTANCE OF 1120.99 FEET TO THE SOUTH LINE OF THE NORTH ¼ OF GOVERNMENT LOT 2 OF AFOREMENTIONED SECTION 9; THENCE SOUTH 89"58'35" EAST, ALONG SAID SOUTH LINE, A DISTANCE OF 409.76 FEET TO THE SOUTHEAST CORNER OF SAID NORTH ¼ OF GOVERNMENT LOT 2 OF SECTION 9; THENCE NORTH 00°32'11" WEST, ALONG THE EAST LINE OF SAID NORTH ¼ OF GOVERNMENT LOT 2 OF AFOREMENTIONED SECTION 9, AND ITS NORTHERLY PROJECTION THEREOF, A DISTANCE OF 1014.01 FEET TO AN INTERSECTION OF THE AFOREMENTIONED WESTERLY RIGHT OF WAY LINE OF INTERSTATE NO. 75, LYING ON A CURVE CONCAVE WESTERLY, HAVING A RADIUS OF 5579.58 FEET, AND BEING SUBTENDED BY A CHORD HAVING A BEARING AND DISTANCE OF SOUTH 24°29'23" EAST, 362.46 FEET; THENCE SOUTHERLY ALONG THE ARC OF SAID CURVE AND SAID WESTERLY RIGHT OF WAY LINE, THROUGH A CENTRAL ANGLE OF 03°43'07", AN ARC DISTANCE OF 362.52 FEET TO THE POINT OF BEGINNING.

CONTAINING 27.88 ACRES, MORE OR LESS.






EXHIBIT "B"

