CITY OF ALACHUA WAYFINDING MASTER PLAN

TASK 3: Design







ALACHUA CRA COMMUNITY REDEVELOPMENT AGENCY

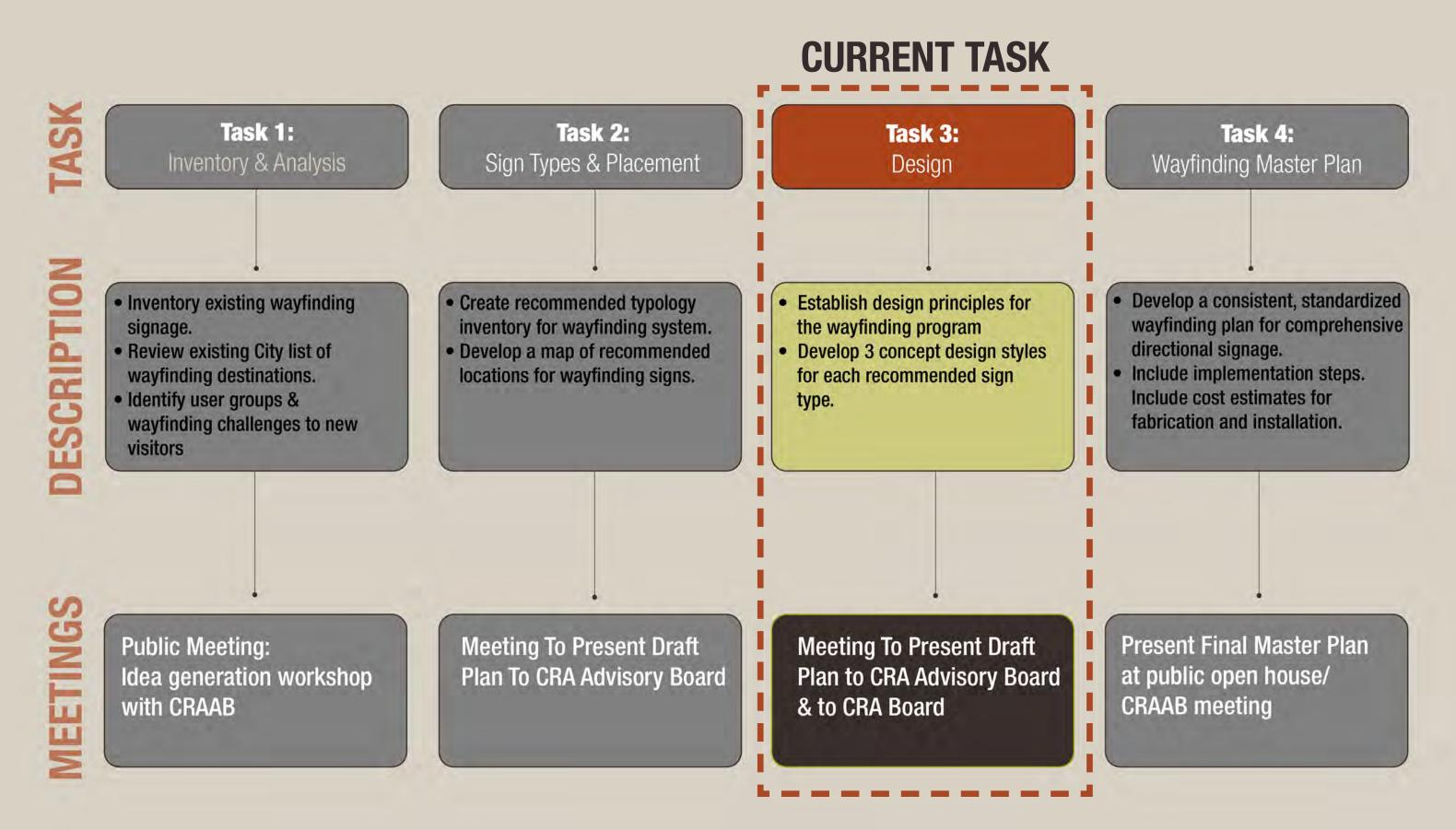
Alachua, FL 32615

prepared by:



City of Alachua Community Redevelopment Agency Department of Planning & Community Development 15100 NW 142nd Terrace Phone: 386.418.6134

03.1 Process



CITY OF ALACHUA WAYFINDING MASTERPLAN

03.2 Proposed Sign Typology

GATEWAY

TIMNY

Monumental / large-scale signs which create a sense of arrival and signify entry into the CRA District.



DESTINATION

Destination signs indicate arrival at a key destination point.

AMERICAN TOBACCO **NPAC** → Bay 7/Washington Bldg → University Ford - Kia ↑ Durham Bulls ↑ Reed/Strickland Bldgs ↑ Crowe/Fowler Bldgs ↑ Lucky Strike Bldg \rightarrow Restaurants

Directional signs provide

information for pedestrian

and vehicular travelers in

their destination.

order to get them safely to

DIRECTIONAL

PARKING

hurch

Street

Garage



Parking signage directs vehicular visitors to available public parking lots.

CITY OF ALACHUA WAYFINDING MASTERPLAN

03 | DESIGN



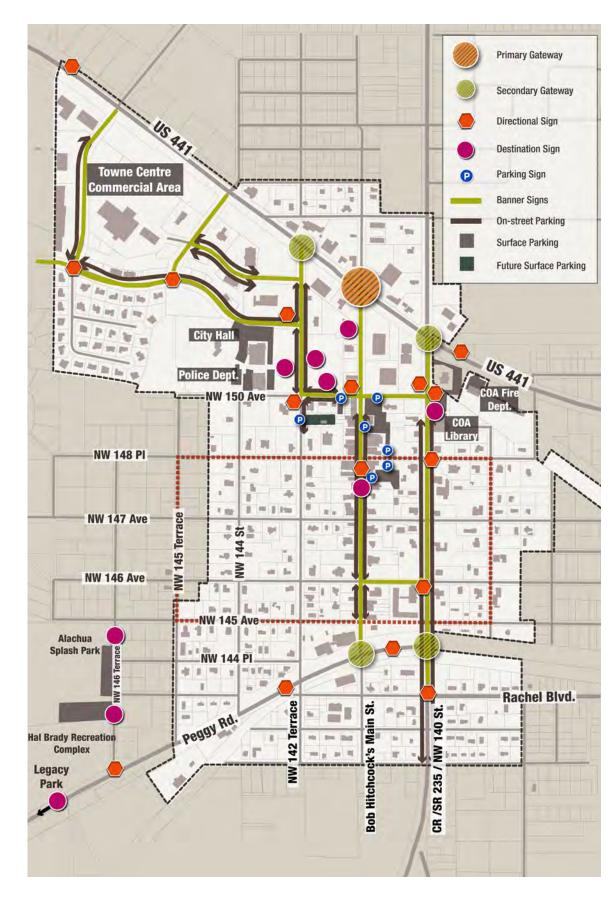
BANNER



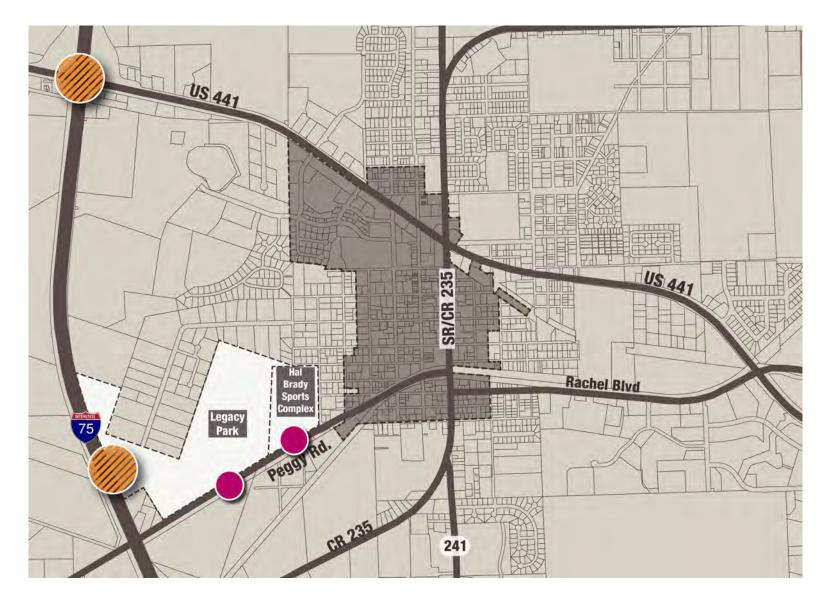


Banner signs create a festive atmostphere and continue the City's branding throughout the **CRA** District for a cohesive streetscape.

03.3 Proposed Sign Typology



CONTEXT MAP



CITY OF ALACHUA WAYFINDING MASTERPLAN



03.3 | Signage Design GATEWAY

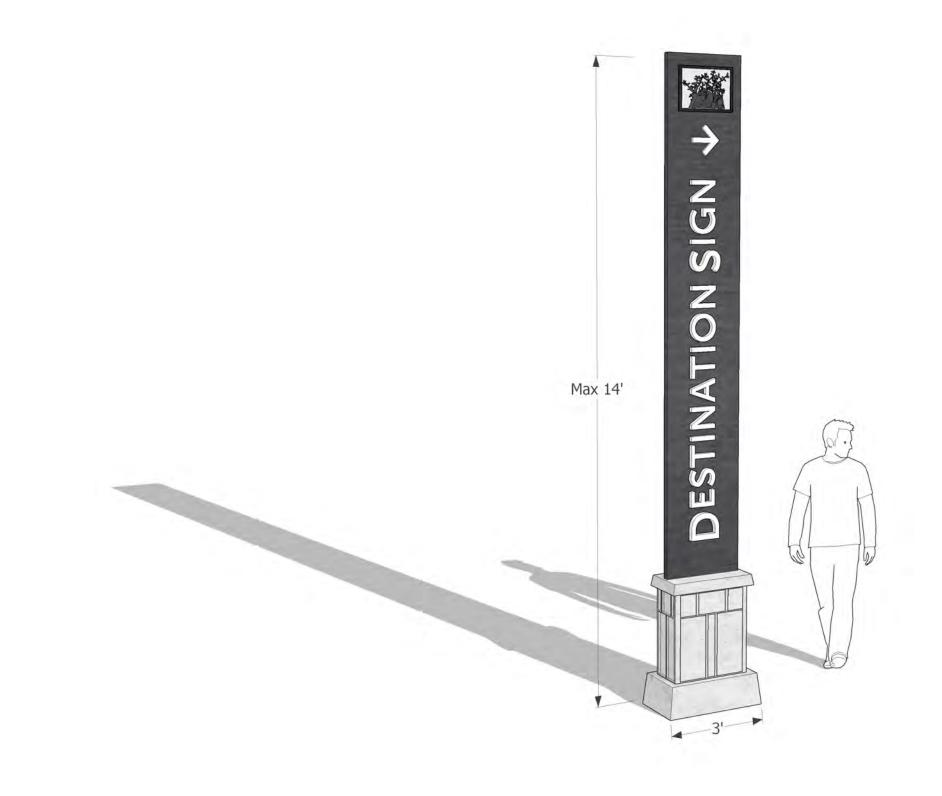


OPTION 1

CITY OF ALACHUA WAYFINDING MASTERPLAN

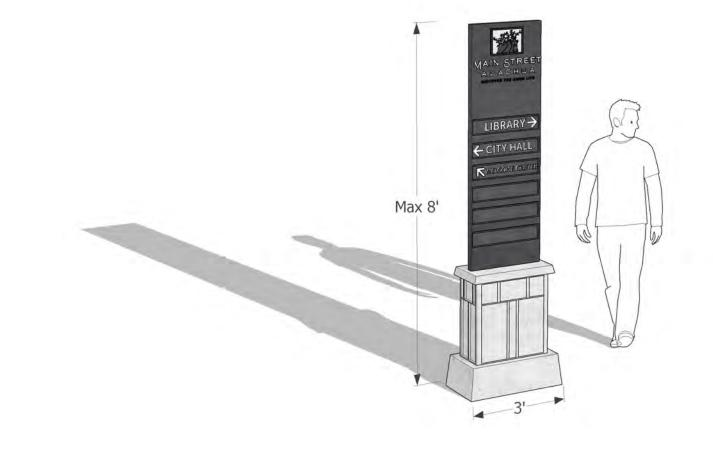
03.4 | Signage Design DESTINATION

PTION 1



CITY OF ALACHUA WAYFINDING MASTERPLAN

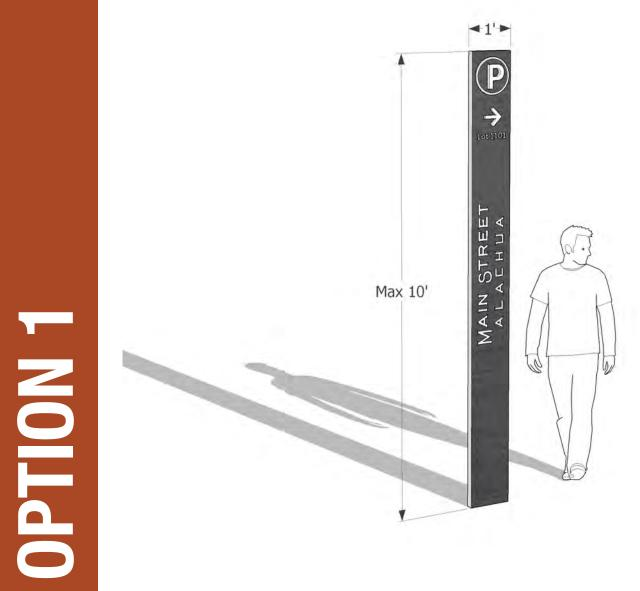
03.5 | Signage Design DIRECTIONAL



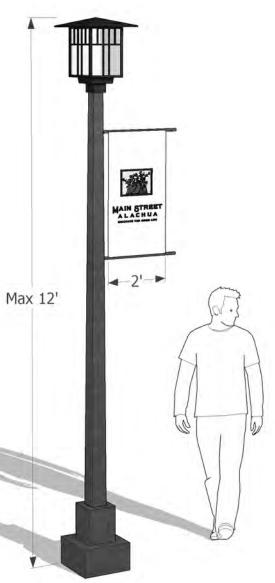
PTION 1

CITY OF ALACHUA WAYFINDING MASTERPLAN

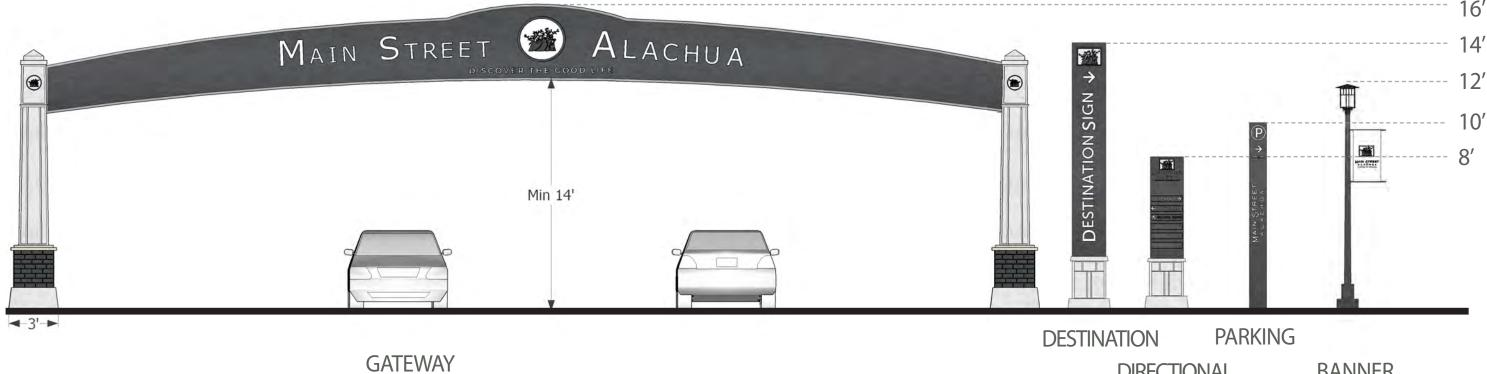
03.6 | Signage Design PARKING + BANNER



CITY OF ALACHUA WAYFINDING MASTERPLAN



03.7 | Signage Design HIERARCHY



OPTION 1

CITY OF ALACHUA WAYFINDING MASTERPLAN

BANNER DIRECTIONAL



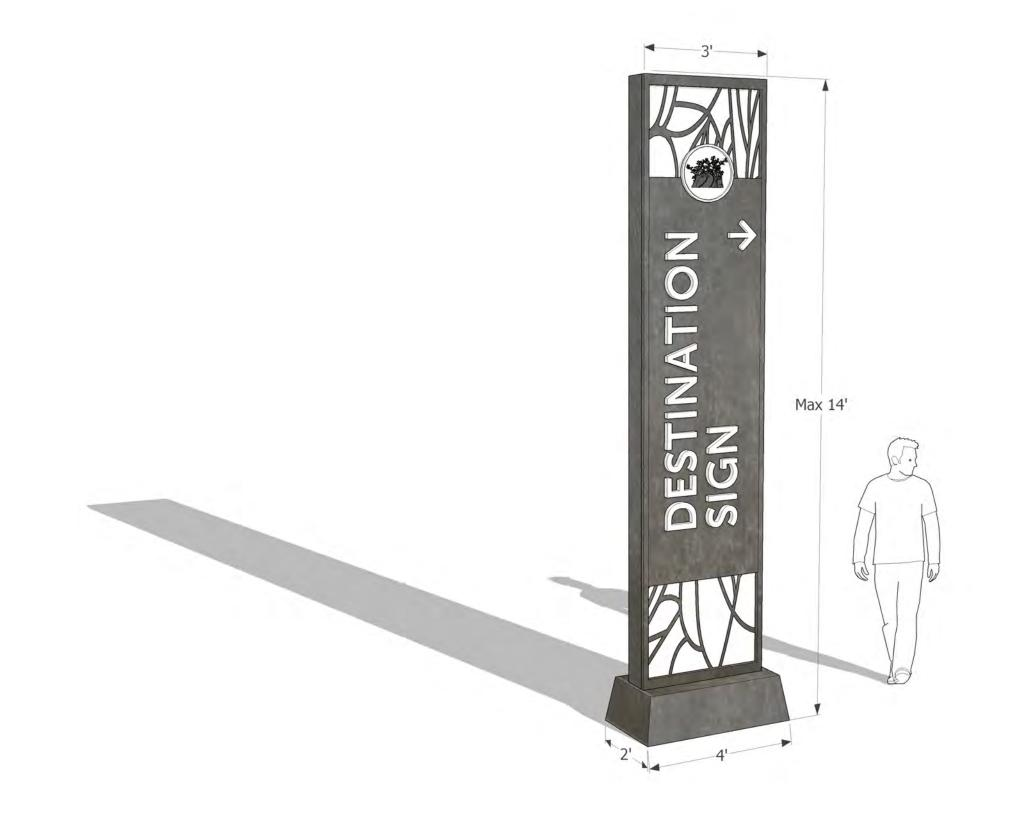
03.8 | Signage Design GATEWAY

OPTION 2



CITY OF ALACHUA WAYFINDING MASTERPLAN

03.9 | Signage Design DESTINATION



OPTION 2

CITY OF ALACHUA WAYFINDING MASTERPLAN

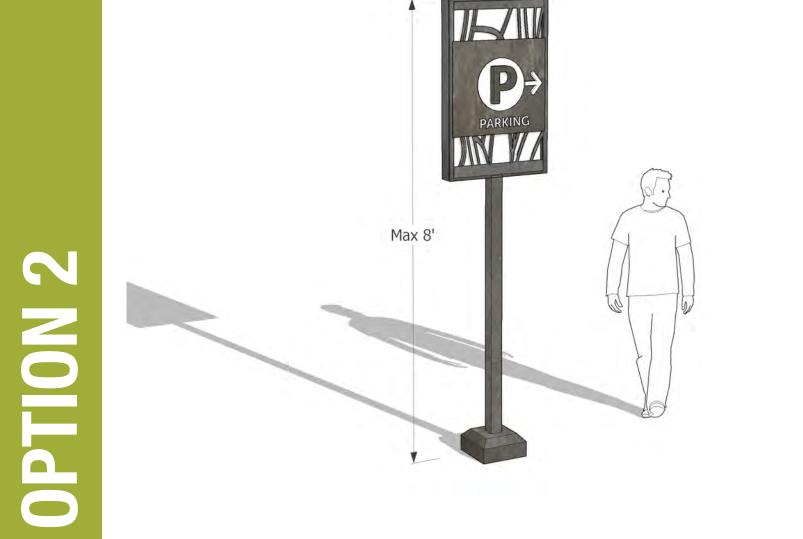
03.10 Signage Design DIRECTIONAL

LIBRARY -> 6 CITY HALL WELCOME T Max 8' 2' 4'

OPTION 2

CITY OF ALACHUA WAYFINDING MASTERPLAN

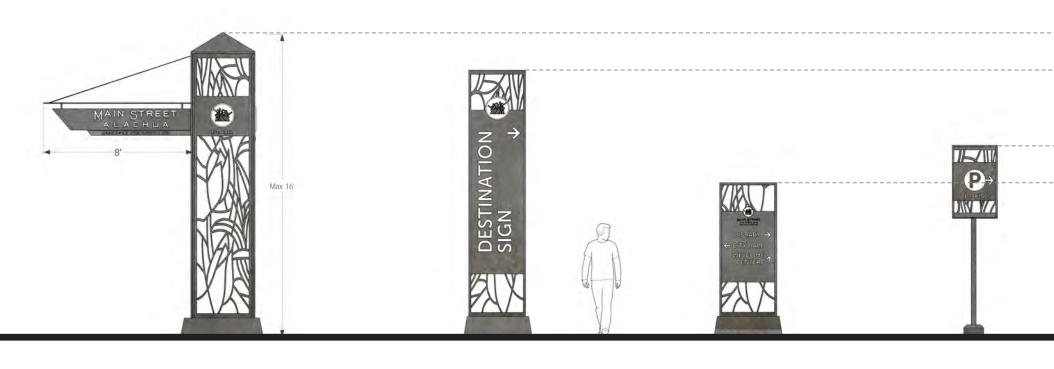
03.11 | Signage Design PARKING + BANNER





CITY OF ALACHUA WAYFINDING MASTERPLAN

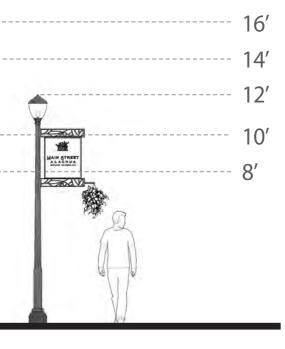
03.12 | Signage Design HIERARCHY



GATEWAY DESTINATION DIRECTIONAL PARKING

CITY OF ALACHUA WAYFINDING MASTERPLAN

03 | DESIGN




BANNER



03.13 | Signage Design GATEWAY

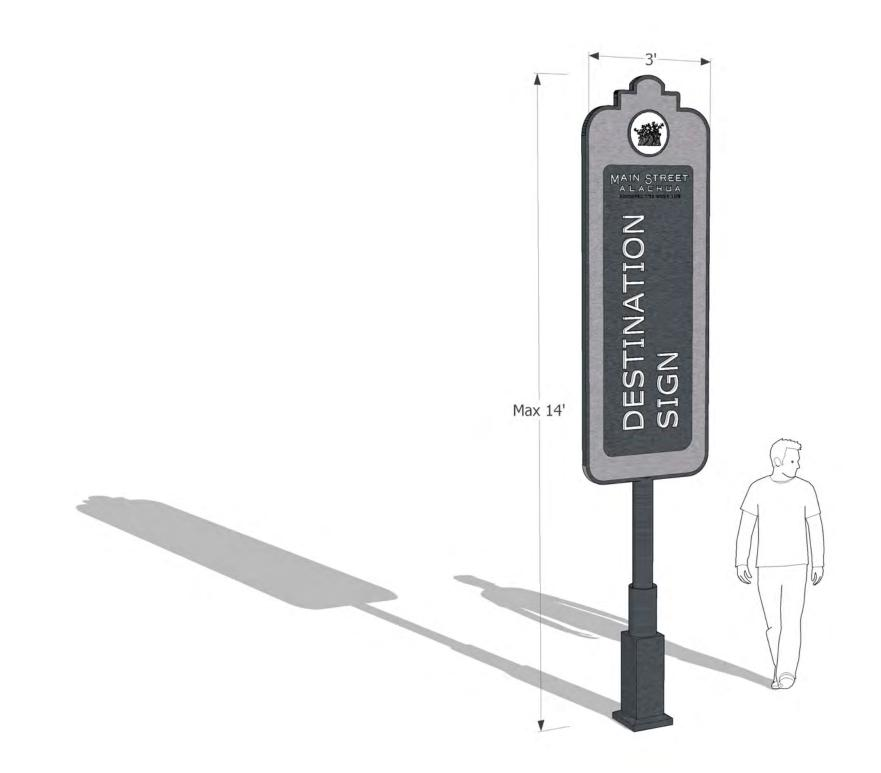
OPTION 3



CITY OF ALACHUA WAYFINDING MASTERPLAN

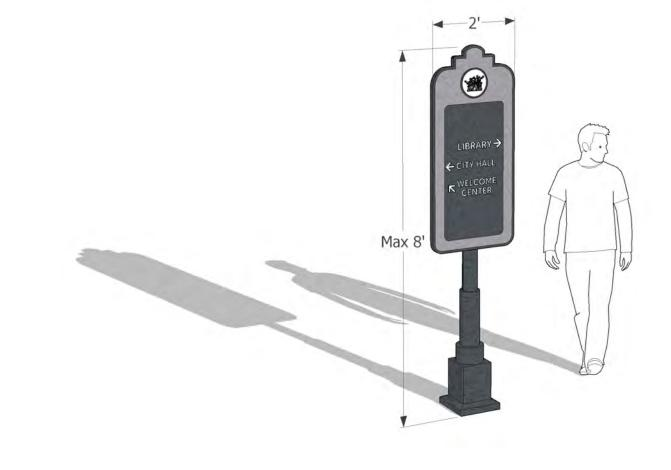
03.14 | Signage Design DESTINATION

OPTION 3



CITY OF ALACHUA WAYFINDING MASTERPLAN

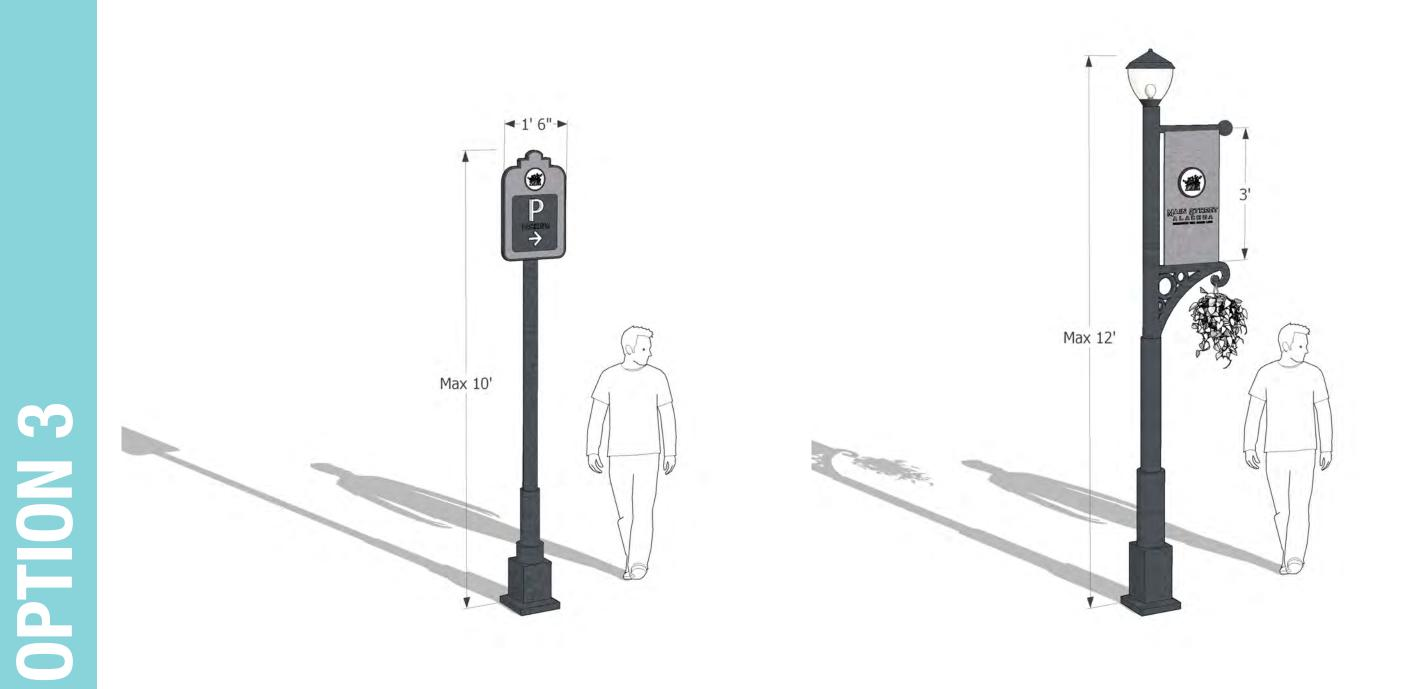
03.15 | Signage Design DIRECTIONAL



OPTION 3

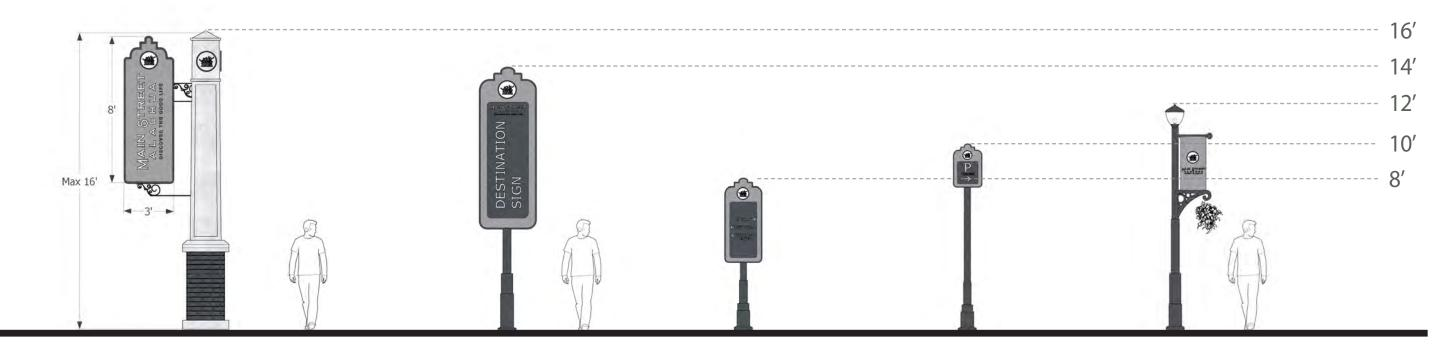
CITY OF ALACHUA WAYFINDING MASTERPLAN

03.16 | Signage Design PARKING + BANNER



CITY OF ALACHUA WAYFINDING MASTERPLAN

03.17 | Signage Design HIERARCHY



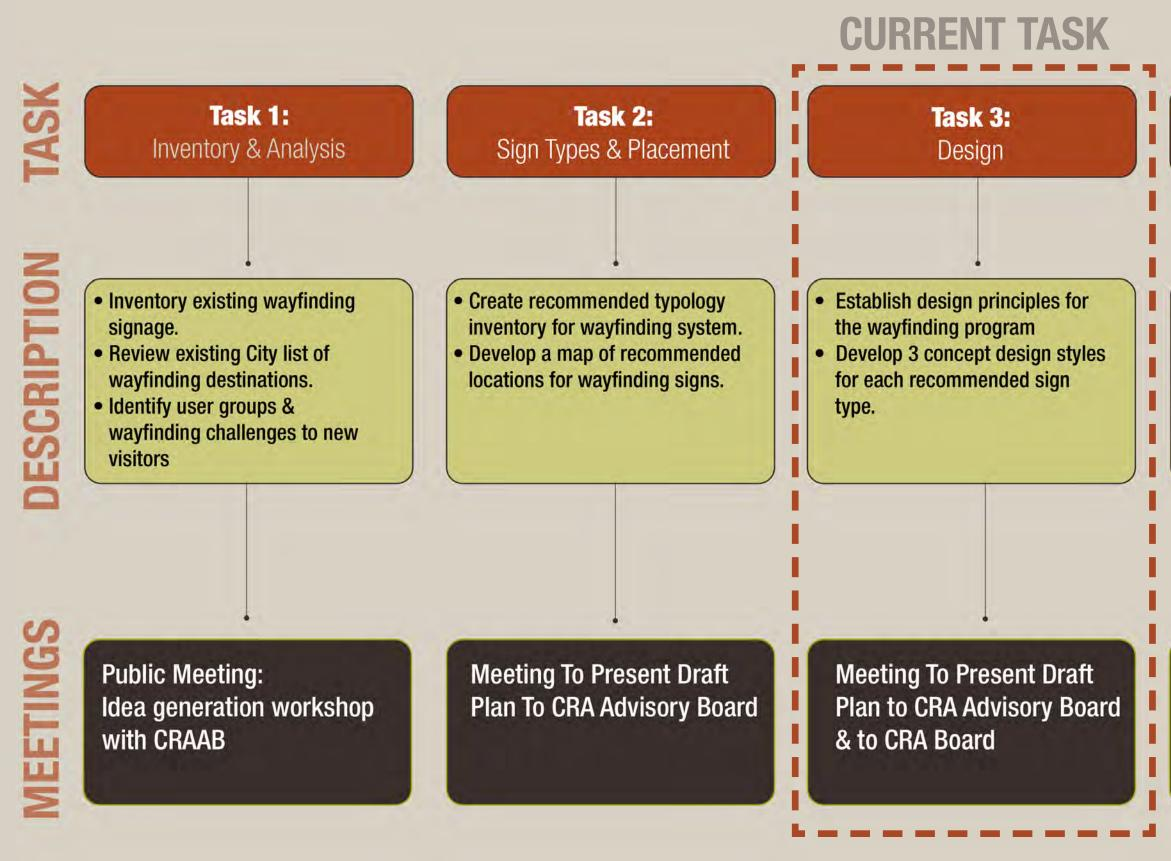
GATEWAY DESTINATION DIRECTIONAL PARKING

CITY OF ALACHUA WAYFINDING MASTERPLAN

03 | DESIGN

BANNER

03.18 Next Steps



03 | DESIGN

NEXT TASK

Task 4: Wayfinding Master Plan

- Develop a consistent, standardized wayfinding plan for comprehensive directional signage.
- Include implementation steps. Include cost estimates for fabrication and installation.

Present Final Master Plan at public open house/ CRAAB meeting

QUESTIONS & COMMENTS?

CITY OF ALACHUA WAYFINDING MASTER PLAN

TASK 3: Design





ALACHUA CRA COMMUNITY REDEVELOPMENT AGENCY

Alachua, FL 32615

prepared by:



MAN CULLUNTY & ...

City of Alachua Community Redevelopment Agency Department of Planning & Community Development 15100 NW 142nd Terrace Phone: 386.418.6134